RVIM Centre for Social Responsibility

Report Title

UBA Rural Immersion-World Health
Day to World Earth Day

April 2022

Scheme

Unnat Bharat Abhiyan and Paryavaran Vahini Scheme

Impact

Exposure to rural environment is an essential requisite in all Unnat Bharat Abhiyan programmes. This programme provided ample opportunity for all the students to visit the villages and understand the problems and challenges faced by residents. In many a case such efforts leads to problem solving and developing innovative mindset. Along with all these every students enhanced their social skills and experienced the empathy factor.



The **Paryavaran Vahini Scheme** was launched in June, 1992 with the basic objective of encouraging people's participation in environmental protection. The salient features of the Scheme are to create environmental awareness and involve people through active participation and reporting of illegal acts pertaining to forests, wildlife, pollution, environmental degradation and cruelty to animals. The Vahinis are also expected to give feedback regarding afforestation and survival of plants and monitoring of ambient air and water quality including vehicular pollution.

The Mission of **Unnat Bharat Abhiyan** is to enable higher educational institutions to work with the people of rural India in identifying development challenges and evolving appropriate solutions for accelerating sustainable growth. It also aims to create a virtuous cycle between society and an inclusive academic system by providing knowledge and practices for emerging professions and to upgrade the capabilities of both the public and the private sectors in responding to the development needs of rural India.

The programme provided the objectives and mission of various schemes and the awareness of using mobile phones to consult the doctors online by using Government App e Sanjeevani.

The participation in the programme was very encouraging and the students and residents of the villages shared the common issues related to health and the need to keep the surroundings clean in the prevention of spread of diseases. The programme had stages of implementation and commenced from planning stage.





R.V. Institute of Management

RVIM-CSR Unnat Bharat Abhiyan & Rural Immersion Programmes 2022

Rural Visit from April 7- April 22, 2022

WORLD HEALTH DAY is celebrated on April 7 Every Year. World Earth Day is celebrated on April 22 Every Year.

Unnat Bharat Abhiyan and Rural Immersion Programmes from April 7 to April 22, 2022 for I Semester MBA

RVIM-CSR Programmes scheduled in Rural Environment.

Information about Villages

About Dasarahalli

According to Census 2011 information the location code or village code of Dasarahalli village is 625701. Dasarahalli village is located in Hosakote Tehsil of Bangalore Rural district in Karnataka, India. It is situated 6km away from sub-district headquarter Hosakote (tehsildar office) and 30km away from district headquarter Bangalore Rural. As per 2009 stats, Doddahulluru is the gram panchayat of Dasarahalli village.

The total geographical area of village is 66.58 hectares. Dasarahalli has a total population of 1,692 peoples. There are about 364 houses in Dasarahalli village. Hosakote is nearest town to Dasarahalli for all major economic activities, which is approximately 6 km away.

MAP:

 $\frac{\text{https://www.google.com/maps/place/Dasarahalli,+Karnataka+562114,+India/@13.096259,77.835668,2}{18m/data=!3m1!1e3!4m5!3m4!1s0x3bae05df4d43cc53:0x3cf9620648160782!8m2!3d13.0960653!4d77}{.8352987?hl=en-US}$

PIN: Karnataka 562114

About Aralamallige

According to Census 2011 information the location code or village code of Aralamallige village is 625119. Aralamallige village is located in Dod Ballapur Tehsil of Bangalore Rural district in Karnataka, India. It is situated 5km away from sub-district headquarter Dod Ballapur (tehsildar office) and 40km away from district headquarter Bangalore Rural. As per 2009 stats, Aralumallige is the gram panchayat of Aralamallige village.

The total geographical area of village is 754.14 hectares. Aralamallige has a total population of 2,264 peoples. There are about 569 houses in Aralamallige village. Dod Ballapur is nearest town to Aralamallige for all major economic activities, which is approximately 5km away.

MAP:

 $\frac{\text{https://www.google.com/maps/place/Aralumallige,+Karnataka+561203,+India/@13.272504,77.50847,4}{37m/data=!3m1!1e3!4m5!3m4!1s0x3bb1df13bd389c79:0x753f9b901d8092f6!8m2!3d13.2724069!4d77}{.5084351?hl=en-US}$

PIN: Karnataka 561203

About Alappanahalli

According to Census 2011 information the location code or village code of Alappanahalli village is 625684. Alappanahalli village is located in Hosakote Tehsil of Bangalore Rural district in Karnataka, India. It is situated 3.5km away from sub-district headquarter Hosakote (tehsildar office) and 34km away from district headquarter Bangalore Rural. As per 2009 stats, Kumbalahalli is the gram panchayat of Alappanahalli village.

The total geographical area of village is 133.91 hectares. Alappanahalli has a total population of 1,103 peoples. There are about 214 houses in Alappanahalli village. Hosakote is nearest town to Alappanahalli for all major economic activities, which is approximately 3.5km away.

MAP:

https://www.google.com/maps/place/Alappanahalli,+Karnataka+562129,+India/@13.102107,77.775466,437m/data=!3m1!1e3!4m5!3m4!1s0x3bae05779e648943:0xf449b9a9ef8d3fbb!8m2!3d13.1021075!4d77.7754663?hl=en-US

PIN: Karnataka 562129

About Attibele

According to Census 2011 information the location code or village code of Attibele village is 625510. Attibele village is located in Hosakote Tehsil of Bangalore Rural district in Karnataka, India. It is situated 10km away from sub-district headquarter Hosakote (tehsildar office) and 40km away from district headquarter Bangalore Rural. As per 2009 stats, Giddappanahalli is the gram panchayat of Attibele village.

The total geographical area of village is 253.88 hectares. Attibele has a total population of 1,564 peoples. There are about 338 houses in Attibele village. Hosakote is nearest town to Attibele for all major economic activities, which is approximately 10km away.

MAP:

 $\frac{\text{https://www.google.com/maps/place/Attibele,+Karnataka+562129,+India/@13.169547,77.793175,437}}{\text{m/data=!3m1!1e3!4m5!3m4!1s0x3bae0382d2e01a41:0x430fa8746d82100d!8m2!3d13.1697832!4d77.}}}{7931226?hl=en-US}$

PIN: Karnataka 562129

About Devanagondi

According to Census 2011 information the location code or village code of Devanagondi village is 625724. Devanagondi village is located in Hosakote Tehsil of Bangalore Rural district in Karnataka, India. It is situated 17km away from sub-district headquarter Hosakote (tehsildar office) and 30km away from district headquarter Bangalore Rural. As per 2009 stats, Devanagundi is the gram panchayat of

Devanagondi village.

The total geographical area of village is 629.33 hectares. Devanagondi has a total population of 2,004 peoples. There are about 472 houses in Devanagondi village. Hosakote is nearest town to Devanagondi

for all major economic activities, which is approximately 15km away.

MAP:

https://www.google.com/maps?ll=12.960361,77.83839&z=18&t=h&hl=en-US&gl=US&mapclient=embed&q=Devanagondi+Hosahalli+Karnataka+562114

PIN: Karnataka 562114

About Alahalli/Halhalli

According to Census 2011 information the location code or village code of Alahalli village is 625118. Alahalli village is located in Dod Ballapur Tehsil of Bangalore Rural district in Karnataka, India. It is situated 2km away from sub-district headquarter Dod Ballapur (tehsildar office) and 40km away from district headquarter Bangalore Rural. As per 2009 stats, Aralumallige is the gram panchayat of Alahalli

village.

The total geographical area of village is 225.07 hectares. Alahalli has a total population of 1,172 peoples. There are about 295 houses in Alahalli village. Dod Ballapur is nearest town to Alahalli for all major

economic activities, which is approximately 2km away.

MAP:

https://www.google.com/maps/place/Alahalli,+Karnataka+561203,+India/@13.277025,77.522221,437 m/data=!3m1!1e3!4m5!3m4!1s0x3bb1df093c279bd3:0x74e6834aa04347ae!8m2!3d13.2770254!4d77.5

222209?hl=en-US

PIN: Karnataka 561203

Students Could Choose any One Village to Visit on any 2 Days in Designated Batches by following all safe practice during travel and Covid Prevention Protocol and related Government Guidelines as on Date of Visit. Also based on travel time and distance. Accordingly four villages were covered during the allotted date and time and academic work...

3

Travel

Travel Preferably in Public Transport and wherever required by local auto service on sharing basis.

Expenditure

Full expenses were reimbursed to students after submission of the report in prescribed format. The funds are supported by Unnat Bharat Abhiyan Grant/Institute Support with the Approval from the Director.

Attendance

Prior permission from the Head of the Institute was obtained.

Requested Voluntary Medical Team of Experts on Panel for Advisory

- 1. Dr. Dayalu, Gen. Physician & Women Healthcare Specialist
- 2.Dr.Trapthi Kamat, Assistant Professor, RVCP
- 3. Ms. Sheela J, HOD Obstetrics & Gynaec Nursing, RVCN
- 4. MBA Student Support-Dr.Kokila Kulkarni, BAMS

Advisory for Diet & Nutrition

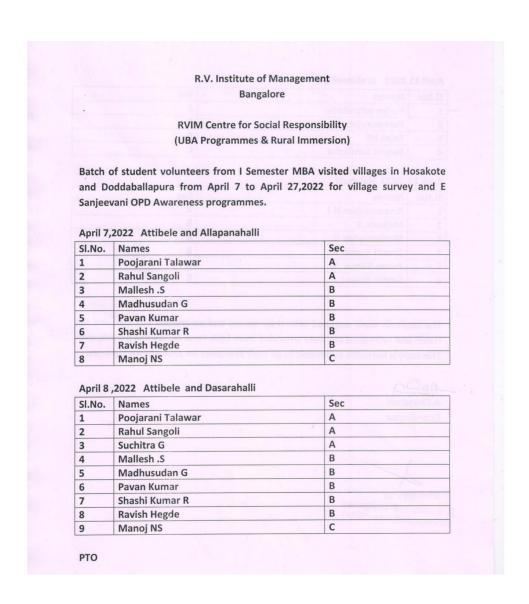
1. Dr.Trupti Bagul-Khairnar (Founder Ojas Ayurveda & Nutrition Clinic)

Advisory for Teleconsultation Awareness Programme –E Sanjeevani OPD

- 1. A.Chandran, Coordinator RVIM-CSR
- 2. MBA Student Sahana ,III Semester MBA

Brief overview of activities in Unnat Bharat Abhiyan adopted Villages

RVIM HAS ADOPTED 6 VILLAGES IN 2019 UNDER UBA Initiative of Government of India and National Coordination through IIT Delhi. The Regional Coordinating Institute is IISc , Bangalore.



Date wise Participants List

Sl.No.	,2022 Aralumallige	Sec	
1.	Suriya priyashree	A	
	Ramanaujam H J	В	
3	Tejas HP	В	
4	Swami Samiksha	C	
•	7, 2022 Halahalli	Sec	diam'r
SI.No.	Names		DITTO .
1	Ramanaujam H J	B B	
2	Mallesh .S	B	Agril
3.	Madhusudan G	В	2014 PUT
4	Shashi Kumar R	В	
5	Pavan Kumar M		
6 The st	Ravish Hegde udents were engaged with their	B survey and awareness Full Day a	and the
The stravel	udents were engaged with their and refreshments were provided	survey and awareness Full Day a f from UBA Fund for all the partic taff Members for Attendance Upda	ipants.
The stravel	udents were engaged with their and refreshments were provided	survey and awareness Full Day a	ipants.
The stravel This co	udents were engaged with their and refreshments were provided by is herewith submitted to all Sindran	survey and awareness Full Day a	ipants.
The stravel	udents were engaged with their and refreshments were provided by is herewith submitted to all Sindran	survey and awareness Full Day a	ipants.
The stravel This co	udents were engaged with their and refreshments were provided by is herewith submitted to all Sindran	survey and awareness Full Day a	ipants.
The stravel This co	udents were engaged with their and refreshments were provided by is herewith submitted to all Sindran	survey and awareness Full Day a	ipants.
The stravel This co	udents were engaged with their and refreshments were provided by is herewith submitted to all Sindran	survey and awareness Full Day a	ipants.
The stravel This co	udents were engaged with their and refreshments were provided by is herewith submitted to all Sindran	survey and awareness Full Day a	ipants.
The stravel This co	udents were engaged with their and refreshments were provided to all Signature.	survey and awareness Full Day a	ipants.
The stravel This co	udents were engaged with their and refreshments were provided to all Signature.	survey and awareness Full Day a	ipants.

Program Brief

The student volunteers had to visit the Gram Pancyat Office, Health Department Offices and local schools to brief about the rural visit programme , tele consultation awareness and village survey and other relevant information .Later to that door to door visits were conducted in every village by the teams consisting of 3-5 volunteers.

The functioning of e-Sanjeevani OPD, a teleconsultation app was explained with a mobile phone. The first time registration in the portal was guided through. Also

posters were used for providing visual display. The local authorities, Anganwadi, schools and Asha Karyakarthas provided their support.

Around 100 members in each village was covered on an average with 500 beneficiaries during the entire course of programme with 20 students participation and 3 Staff members support.

Impact

Exposure to rural environment is an essential requisite in all Unnat Bharat Abhiyan programmes. This programme provided ample opportunity for all the students to visit the villages and understand the problems and challenges faced by residents. In many a case such efforts leads to problem solving and developing innovative mindset.

Along with all these every students enhanced their social skills and experienced the empathy factor.

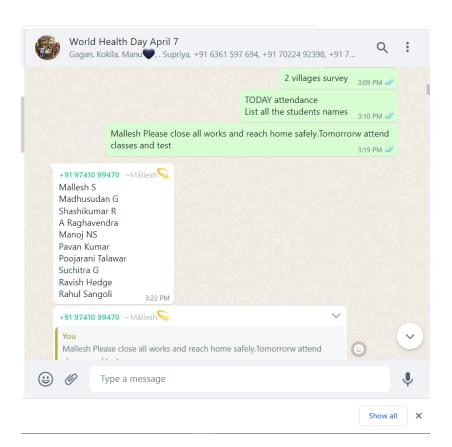
Report Prepared by

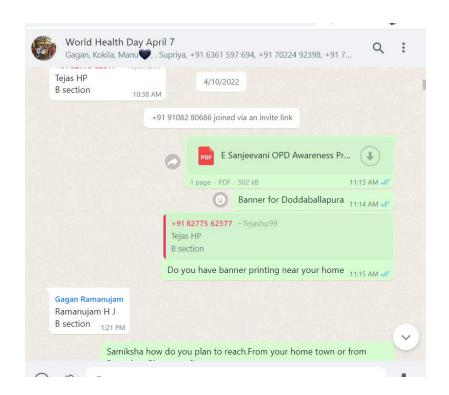
A.Chandran
Assistant Professor, Dept. of General Management
Coordinator RVIM-CSR & UBA

ANNEXURE

R.V. Institute of Management Bangalore World Health Day to World Earth Day April 7-22, 2022 List of I Semester MBA students visiting the villages on the mentioned dates as a part of Unnat Bharat **Abhiyan and Rural Immersion Programmes** Village Dates Section Signature Names Informed - Shall Allen Attibele, Hosakote April 7 Mallesh S Attibele, Hosakote A' April 7 Bourspeu: Rahul sangolli Attibele, Hosakote April 7 Ravish Hegde ShaSluhuma Rahul sangelli B' April 7 Attibele, Hosakote BI Attibele, Hosakote April 7 Pavan Kumar April 7 Attibele, Hosakote Poojarani Talawar Alappanahalli, Hosakote April 7 Amit Kamadollishettaru Amit. S-Karnadollishellarly Alappanahalli, Hosakote "B' April 7 B Shashank Alappanahalli, Hosakote April 7 Madhusudan G 24°us Alappanahalli, Hosakote April 7 Manoj ns Alappanahalli, Hosakote Harshitha Grinivas Alappanahalli, Hosakote April 7 Bharath ks Dasarahalli, Hosakote April 8 Suchitra Dasarahalli, Hosakote April 8 Kokila Kulkarni April 8 Dasarahalli, Hosakote A.Raghavendra fv) ad horr Maina GC Dasarahalli, Hosakote April 8 Dasarahalli, Hosakote April 8 A.Raghavendra Aralumallige, Doddaballapura C April 11 Swami Samiksha P Aralumallige, Doddaballapura April 11 A D Suriya Priyasree April 19 Aralumallige, Doddaballapura co Mehul V Bhaskar Halahalli, Doddaballapura April 21 Manoj rakshath Halahalli, Doddaballapura April 22 R Anand Kumar Halahalli, Doddaballapura April 22 Vipul Vilas Naik Halahalli, Doddaballapura April 22 Deepak girish kalyani Each student is to visit the village on the mentioned dates only. The subsequent second visit can be undertaken on April 11,19 or 21 with prior permission .

Pre Programme Team Building and Location





Photographs



Volunteers at Hosakote Auto Stand on E Sanjeeani Awareness



Teleconsultation Awareness at Attibele Village



Group Instructions at Attibele Village



Door to Door Awareness on Tele consultation App



Awareness at Health Camp in Attibele Village School Premises



Volunteers at Dasarahalli School



Village Survey



E Sanjeevani OPD Awareness in Aralumallige Village ,Doddaballapura



Awareness at Anganvadi in Aralumallige Village ,Doddaballapura
